

March 2022 - slide deck





Presentation Outline

My Role:

- Share some examples of Indigenous business opportunities related to mining
- Explain mining in everyday language
- Share some insights into this unique sector

Presentation Outline:

- Opportunities for Indigenous mining jobs, businesses and agreements in New Brunswick
- Life cycle of mining related to New Brunswick and potential economic opportunities for indigenous communities
- 3. End with a few key points relevant to economic development officers related to mining

Why Explore for Minerals?

Society is increasingly dependent on minerals!

. Metals

Copper for electrical wires,
Zinc to galvanize steel,
Gold for jewelry/electronics
REE for electronics

. Aluminum

Critical for transportation

. Minerals

Gypsum for wallboard

. Rocks

Gravel for highways and building foundations, Granite for building, Limestone to make cement







Why Talk About Mining Importance to Indigenous Communities?

Indigenous Peoples have long used and traded rocks, metals and minerals that are culturally important

Four reasons:

- Jobs and contracts
 - mining is #2 employer of Indigenous people in Canada
- 2. Numerous agreements with Indigenous communities
 - potential for significant benefits
- 3. Mines are spread across New Brunswick and Canada
 - remote, rural and suburban locations
- 4. Mining sector not well known:
 - many people have never visited a mine or learned about them



Indigenous Employment in Mining (2019)

- High levels of major mine employees are Indigenous
- Direct and indirect employment exceeds 719,000 jobs in Canada.
 In New Brunswick, approximately 6,180 people are employed in the mineral sector
- Indigenous people make up 12% of Canada labour force in the mineral sector
- Many attractive jobs that build work skills
- Jobs exist in all regions of the province















Photos: Jerry Asp

PDAC infographics

Typical Mining Jobs











Mine
Workings
Surveyor`s
helper
Miner
Driller

Heavy

Equipment

Operator

Shift

Mill/Shop
Trades
helper/
apprentice
Warehouse
assistant
janitor
Technicians
Certified
Etc.

Offices
Students
Secretarial
Admin
Engineers
Geologists
Technicians
Accountan

Camp
Janitorial
Kitchen
Cook
Admin
Repairs
Safety
Security
Etc.

Roads, Etc. Snow removal Road work Trucking Gravel pit Supplies Diesel fuel Explosives

Goods and Services Contracts

- Mines require a wide variety of goods:
 - · Food, lumber, gravel, vehicles and parts, signs, pickets, ...
- Mines often contract out specific services:
 - Security, environmental monitoring, snow removal, food services, accounting, road maintenance, transportation, ...
- Companies of various sizes bid on these contracts:
 - Many mines prefer to contract local companies and recognize the value of using Indigenous companies

March 2022

Canadian Mining Sector's Wages and Salaries (2020)

With the «Average Weekly Earnings by Industry » at \$2,099 in 2020, the Mining, quarrying, and oil and gas extraction sector boasts the highest wages and salaries of all industrial sectors in Canada. https://www150.statcan.gc.ca/t1/tbl1/en/tv.action?pid=1410020401

- . Mineral sector represents 1 in every 29 jobs in Canada.
- . Mineral Industry is the top private sector industrial employer of **Indigenous peoples** with **12%** of the Canadian **Iabour force**.

Indigenous Community Active Mining Agreements

Active Agreements

- Impact and Benefits Agreement
- Socio- Economic Agreement
- Exploration Agreement
- Participation Agreement
- Cooperation Agreement
- Memorandum of Understanding
- Letter of Intent
- Surface Lease Agreement
- Other Agreement Type

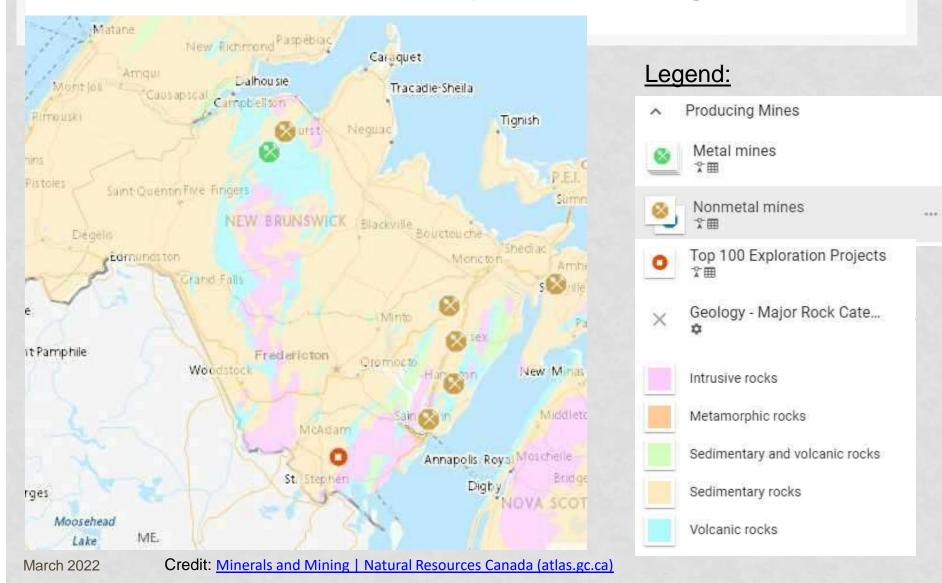


New Brunswick's Capacity-Building Initiatives for Indigenous Communities

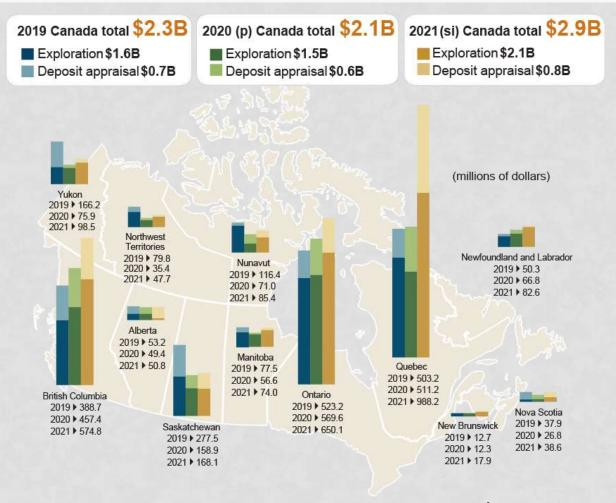
- In 2012: **First Nations Underground Core Mining Training Program**: Done through the New Brunswick Community College (**NBCC**) is a partnership between (AWDI), (PETL), and **Trevali's Halfmile Mine** in the Bathurst Mining Camp. Twelve (12) people from **Elsipogtog, Pabineau, Eel Ground, Esgenoopetitj, Eel River Bar** and **Metepenagiag** were selected and trained.
- In 2017: Atlantic Canada's first specialized training centre for the mining and drilling sectors will be headquartered at the NBCC, Bathurst campus. NBCC invested \$265,000, N.B. government \$1.3 million through Regional Development Corporation (RDC) and Department of Post-Secondary Education, Training and Labour (PETL) and, Fed's ACOA, \$185,000 through their Business Development Program.
- In 2019: **Pabineau First Nation prospectors** received a training course on CCNB's mining simulator.

Mining and drilling training centre established in Bathurst (gnb.ca)

New BrunswickMines & Exploration Projects



Exploration and deposit appraisal expenditures, by province and territory, 2019–2021



Credit: nrcan.gc.ca

Top 10 Mineral products in Canada (2020)

		Canada (\$)
1.	Gold	12.3B
2.	Iron Ore	5.6B
3	Coal	4.0B
4.	Copper	3.9B
5.	Potash	3.7B






	Canada (\$) 2019
6. Nickel	3.0B
7. Sand/gravel	2.3B
8. Diamonds	2.9B
9. Stone	2.0B
10. Platinum GM	1.3B

Canada produces some **60 minerals** and metals at **200 mines** and **6,500** sand, gravel and stone **quarries** a year worth nearly **\$48 billion**

Credit: PDAC infographics

Benefits generated by the New Brunswick's mining industry (2019)

- Approximately **6,180** direct, indirect and induced **jobs** in 2019
- Mineral exploration and deposit appraisal expenditures: **\$12.2 million**
- Mineral development expenditures: **\$24.5** million
- Value of mineral production: \$373.9 million



Underground mining of the antimony vein at the Lake George mine.

Credit: Mining Association of Canada

New Brunswick's Mines & Mineral Potential Areas

Mining not well known. Not generally taught in schools!
 However,

New Brunswick's mineral potential:

A) Metallic Minerals:

Zinc, Lead, Copper and Silver (Bathurst area)

- B) Non-metallic Minerals:
 - 1) Potash (Sussex area)
 - 2) Limestone (Havelock, Sussex and Sormany areas)
 - 3) Salt (Sussex area)
 - 4) Silica, Sand & gravel (Sussex area)
- C) Peat (Acadian Peninsula & East Miramichi)

Life Cycle of Mining

Prospecting & Early Exploration



Indigenous Business Opportunities




Mine Closure & Reclamation





Mineral Exploration



Mine Development



Mining

Provincial Government Role in Exploration and Mining

New Brunswick government Role (DERD):

 New Brunswick administers Mining Claims & regulate exploration activities through NB e-CLAIMS, an "electronic mineral claim acquisition" for clients.

NB e-CLAIMS (gnb.ca)

 Generate geoscientific maps and reports to support exploration through a Bedrock and Surficial « Geological Search Tool» or, Related Databases (Mineral Occurrences and Aggregates).

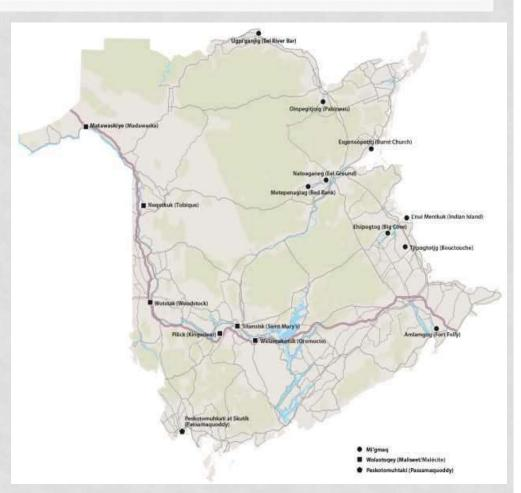
Bedrock Geology Maps 1:50 000 Scale (gnb.ca)

- Permit mine developments and mines
- Enforce safety regulations and assist with mine training
- Require reclamation plans and reclamation bonds for mines

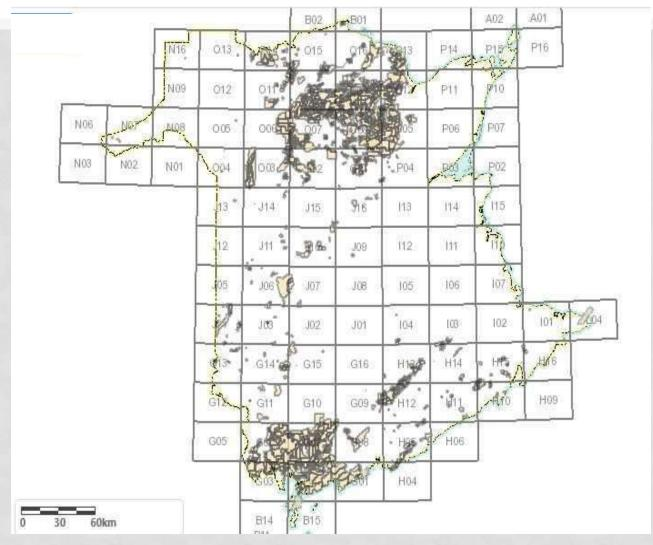
Federal Government Role in Exploration and Mining

Federal government:

- Administer mineral rights on Reserves
- Can participate in environmental assessments of mine proposals
- Helps administer underground exploration, mining, processing and shipping of uranium, explosives, mining taxations, navigable waters, etc.



New Brunswick Mining Claims Titles



Restrictions on Online Claim Staking

No staking

- Indian Reserves
- Parks and some special protected areas
- Temporary areas under study by government

Staking Allowed on Private Land

- More regulations apply for claims on private land
- Mineral sector companies often avoid private land

Mineral Exploration Path



Geology/ Prospecting

Geochemistry

Geophysics

Drilling



Prospector (a Find or an Idea)



Prospector Emilio Doiron Sheba Pit occurrence

- A prospector finding an interesting rock.
- New Brunswick Prospector's licence is purchased for a one-time fee of \$100 from the NB e-CLAIMS website.
- Used to make discoveries of most New Brunswick metal and industrial mineral deposits
- Often work alone spending own \$. Hike through the bush, walk new logging roads, follow creek beds, etc.
- Use a geological rock hammer and gold pan. Collect rock and stream silt samples
- Hope to find a property to option (& negotiate a Net Smelter Return) or sell to a company.



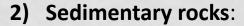
Geological Mapping, Rock Sampling

- Office work reviewing previous assessment works, reading government publications
- Geologist examination, regional traverses, sampling, visiting known mineral localities, mapping



Geology:

- 1) Igneous rocks:
 - a. Plutonic/Granitic;
 - b. Volcanic/Basaltic (« Greenstone belt » with Metallic minerals potential)



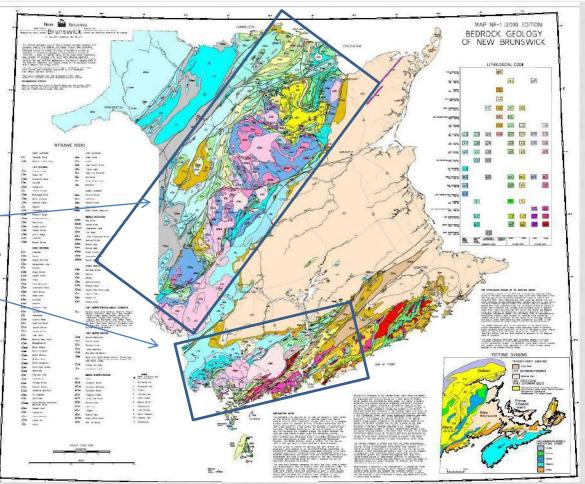
Sandstone, Limestone (with Oil & gas, Potash potential)

3) Metamorphic rocks:


Gneiss

New Brunswick Bedrock Geology Map


Moderate to High
Metallic mineral potential
areas



Credit: 2008 nr1 e.PLF (gnb.ca)



Till Geochemistry Anomalies



Precious metal anomalies in the Clarence Stream-Mount Pleasant area (Bottom slide & mined in the past) Vs Burnthill anomaly larger and more widespread (upper right). Microsoft PowerPoint - Burnthill Web FinalVersion.ppt (gnb.ca)



Airborne Geophysical Surveys

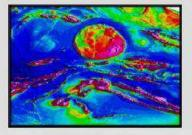
a. Magnetic (Mag) b. Electromagnetic (EM) c. Radiometric

 Collection of data from above or below the earth's surface using a sensing instrument to measure a characteristic like Magnetism.

Airborne Geophysical Surveys

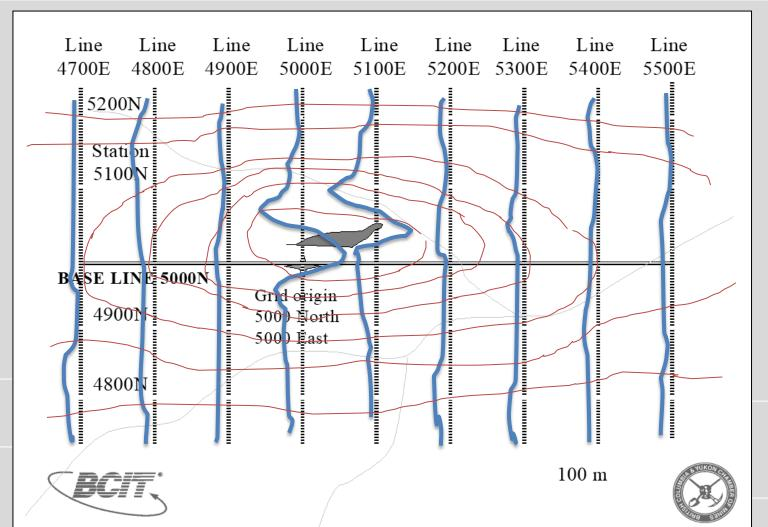








Ground Geophysics Exploration Property Grid EM \(\lambda \) & Mag \(\sum \) Surveys ("Anomaly")






Early Exploration Jobs

Photos from Andreas Lichtblau

- Prospector
- Line Cutters
- Samplers (soil, etc.)
- Geophysical Crew
- Geologist
- Drillers
- Kitchen Helper
- Cook
- Camp Expediter
- Jack of All Trades
- Camp Set-Up





Exploration

Provincial Exploration Assistance Program

The New Brunswick Exploration Assistance Program (NBEAP) encompasses:

- The New Brunswick Prospectors
 Assistance Program,
- the New Brunswick Junior Mining Assistance Program, and
- 3) the **Prospectors Promotion** Program.

NBEAP's budget is of \$877,000 in 2021-2022 and funded by the New Brunswick's Department of Natural Resources and Energy Development

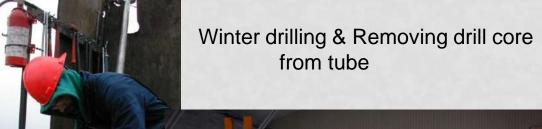


Participants of the Pabineau First Nation prospector training course receiving instructions on CCNB's mining simulator.



Drilling and drill core



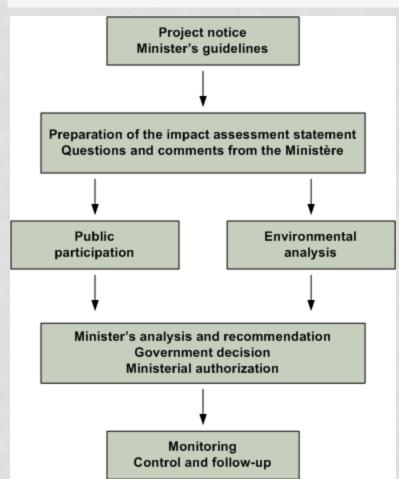




Geologist Logging (Describing) Drill Core & Cutting of drill core



New Brunswick's Environmental and Social Impacts



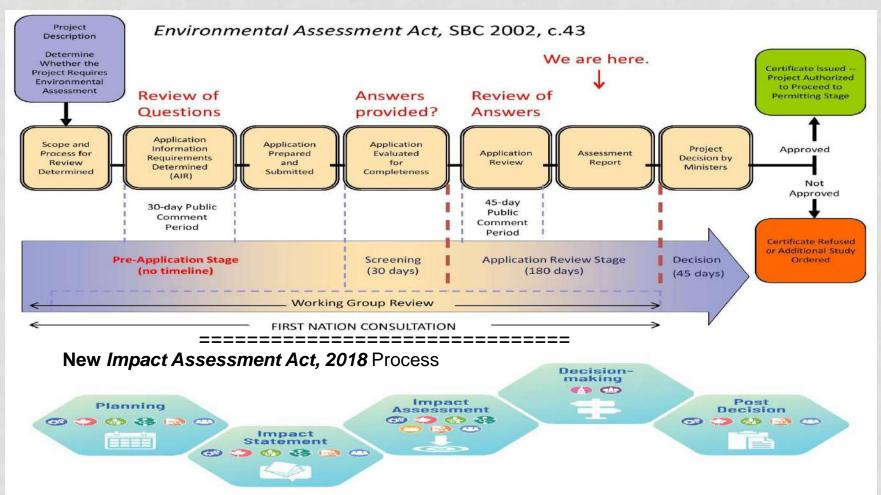
- ➤ Environmental assessment process should begin as soon as possible. If project falls under both (N.B. & Fed) responsibility, usually, a single cooperative EA is carry out. ➤ Description of environmental impacts and mitigation: (N.B's EA + Fed's EA obligations under CEAA (2002) or IIA (2018) &
- under CEAA (2002) or IIA (2018) & Responsible Authority); Advanced Exploration Closure Plan.
- ➤ Guidelines (or, PDAC's E3Plus)
- ➤ Due diligence; N.B's EIA, Public Consultation & accommodation; Baseline environmental studies.
- ➤ Opportunities for community participation.



Advanced Exploration

Federal Environmental Assessment Process Chart

Old CEAA (2002) recently replaced by IIA (2018)





Exploration Camp & Environmental studies

- Environmental sampling and monitoring start as soon as possible
- Major focus on studying surface water, fish and wildlife for baseline data





Credit: Sirios Resources



Aboriginal Exploration and Envionmental Initiatives and Services





IKANAWTIKET is an initiative of the Maritime Aboriginal Peoples
Council through the collaboration of the Native Council of Nova Scotia,
the New Brunswick Aboriginal Peoples Council, the Native Council of
PEI, Fisheries and Oceans Canada, and Environment Canada to serve
as a regional Species at Risk focal point for Aboriginal Peoples residing
on their Traditional Ancestral Homelands in the Maritimes.

IKANAWTIKET helps the Councils and community members find **preferred path** in the **implementation of** the **Species At Risk Act** throughout **Mi'kma'ki**.



Exploration et environment: PDAC's Skookum Jim Awards



Exploration

Hans Matthews, winner of the 2020 Skookum Jim Award is an experienced geologist and member of the Wahnapitae First Nation in Ontario.

As a founder and **President** of the Canadian Aboriginal Minerals Association (CAMA), he has played a key role in the evolution of Indigenous communities as equal partners in the mining industry, bringing together industry and Indigenous leaders, government representatives and youth.

Jim MacLeod was the winner of the 2014 Skookum Jim Award for aboriginal achievement in the mineral industry and environment. President of EnviroCree Ltd and JA MacLeodExploration.

Founder of the Mistissini Geological Resources Centre, MacLeod also serves on the board Cree Mineral Exploration and Canadian Aboriginal Minerals Association.

Skookum Jim Award PDAC 2020








Skookum Jim Award PDAC 2014

Mining Cycle Mineral Industry Sequence


Prospecting / Early Exploration







Mineral Exploration



Mine Development



Bulk Sampling & Environmental Assessments

- Government permits
- Economic feasibility studies
- Raise funds

Evaluation of Potential Value

Factors that determine if a resource is economical include:

- Type of mineral
- Market price of the minerals and metals
- Grade
- Location, accessibility, size and value of the resource
- Access to infrastructure: roads, airstrips
- Distance from markets and supply points
- Regulatory regime: taxes, royalty taxes
- Environmentally safe and socially responsible mining
- Availability of a qualified work force

Agreements between Mining Companies, Province and Aboriginal Communities New Brunswick

- New Brunswick Agreements:

- 1. Halfmile Mine O, IBA Mi'kmaq FNs of: Amlamgog (Fort Folly), Esgenoopetitj, Elsipogtog, L'nui Menikuk (Indian island), Metepenagiag, Natoaganeg (Eel ground), Oinpegitjoig (Pabineau), Tjipogtotjg (Bouctouche), Ugpi'ganjig.
- **2. Sisson Project** AA Province of New Brunswick and New Brunswick's six **Maliseet** First Nations.

IBA = Impact and Benefits Agreement; AA = Accommodation Agreement; O = Other.

aam-eac-e2013.pdf (nrcan.gc.ca)




Atlantic Potash's Millstream Mine Development

Atlantic Potash's exploration project and potential mine and infrastructure **development** would bring significant economic benefits to New Brunswickers:

- . **\$4.5 million** in capital costs during the exploration phase.
- . More than **16,700 direct and indirect jobs** during the construction phase, and about **900 direct and indirect jobs** during regular operation.
- . Approximately \$674 million in wages and salaries during construction, and about \$40 million annually during operation.
- . An estimated \$1.3-billion contribution to GDP during the construction phase, and about \$193 million annually during operation.
- . Approximately \$160 million in taxes during construction, and about **\$23 million in annual taxes** during operation.





Credit: Atlantic Potash



Sisson Mine Development & Maliseet Accommodation Agreement

- -Sisson Mines Ltd.: Development of an open pit tungsten and molybdenum mine, and an ore processing facility, northwest of Fredericton.
- -Sisson Mines Ltd's project will result in:
- 500 jobs created during the construction phase. **300 jobs** over the life of the mine.
- In 2017, the province and six Maliseet First Nations reached an Accommodation agreement to share economic opportunities. A projected 9.8 per cent of provincial royalty revenue that will be generated by the Sisson Mine project under the *Metallic Minerals Tax Act* will be shared with Maliseet F.Ns.

Credit: Sisson Mines

40



Infrastructure Construction Mine & Plant Site

- . If developed, the **Sisson** (**tungsten, molybdenum**) **mine**, New Brunswick would be in operation for **27 years**.
- Will cost an estimated\$579 million to build.
- . Has been hampered by low metal prices.

Credit: Northcliff Resources Ltd., 2021





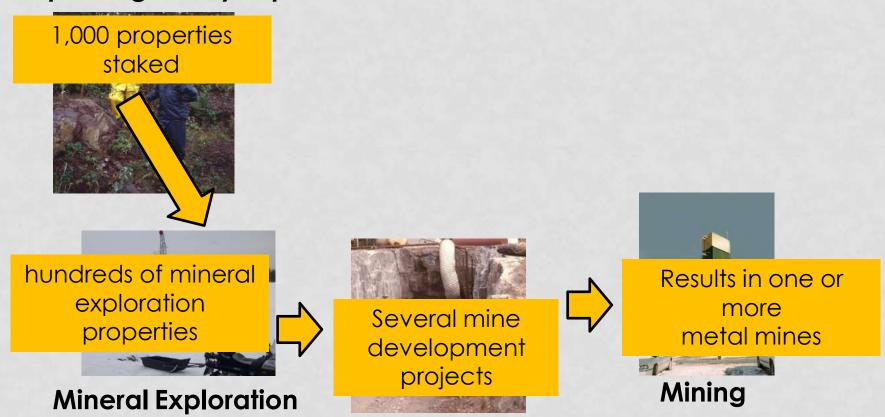
Onsite Accommodation Cafeteria, Gym




Credit: VCC General Contractor - Eleonore Mine

Metal Mine Marathon Mineral Industry Sequence

Prospecting / Early Exploration



Mine Development



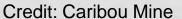
Trevali's Caribou Mine, Bathurst Mining Camp, N.B.

The only **metallic mineral** mine in operation in **New Brunswick** is the zinc-copper-lead-silver-gold **Caribou Mine** and consists of:

- An underground mine
- A 3,000 T/day sulphide flotation recovery plant
- 14% workforce of Mi'kmag First Nation at the mine;
- Concentrate trucking from site to smelter is contracted to Pabineau First Nations Trucking.





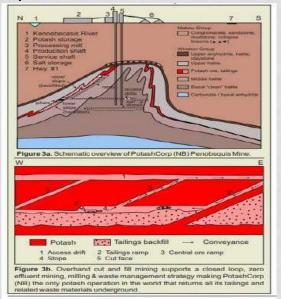




New Brunswick

Significant Potash and Salt Deposits

- . Potash **prices** have **fallen** sharply over the past years under pressure from bloated capacity.
- . Currently, former Nutrien/PotashCorp's **Penobsquis**, **Picadilly**, and **Cassidy mines** are closed down or, on care and maintenance mode.
- . **Atlantic Potash's Millstream** deposit is the only one in development.



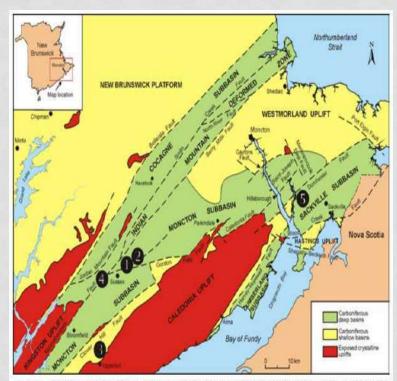


Figure 2a. Late Devonian to Carboniferous subbasins and confirmed deposits of Windsor Group potash and salt in southern New Brunswick (modified from St. Peter 2006). • Potash Corporation of Saskatchewan (New Brunswick Division) Inc.'s Penobsquis potash mine and • their new Picacity potash mine currently being constructed (2009); • the former Clover Hill potash mine; • the Millstream potash prospect and • the Dorchester salt deposit.

Credit: FG6 Front & Back Covers - Online version.cdr (gnb.ca)



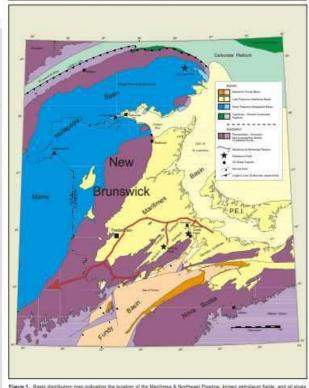
Oil and Gas **New Brunswick**

. New Brunswick is one of the oldest 'oil provinces' in the world. One of the first oil wells in North America was drilled in 1859 southeast of Moncton.

However, in 2018 New Brunswick does **not have** any commercial crude oil production.

. All **oil and natural gas** is declared to be property separate from the soil and vested in the Crown in the right of the **Province**.

However, the <u>Irving Oil Refinery</u> in Saint John is the **largest** refinery in Canada of refined petroleum products.

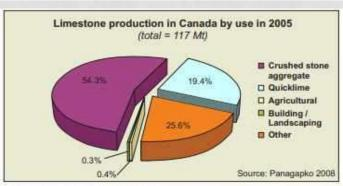




CER – Provincial and Territorial Energy Profiles - New Brunswick (cer-rec.gc.ca) March 2022



Limestone Quarries New Brunswick





Although **limestone** is a relatively **plentiful resource**, not all limestone is capable of meeting the high standards required for certain applications. Strategically located, **high-quality deposits** are **limited**.

Combined **production** from all the quarry operations in New Brunswick is estimated between 700 000 and **1 000 000 tonnes annually**.

- **Producing Quarries** (2019):
- 1) Graymont Inc.'s Havelock mine, **Limestone** & lime 2) Brookville Manufacturing Company's Brookville mine, **Dolomitic lime** 3) Elmtree Resources Ltd.'s Sormany mine, **Limestone**.

Credit: Microsoft PowerPoint - WilsonPresentation_OpenHouse2007.ppt (gnb.ca)

New Brunswick Silica Deposits

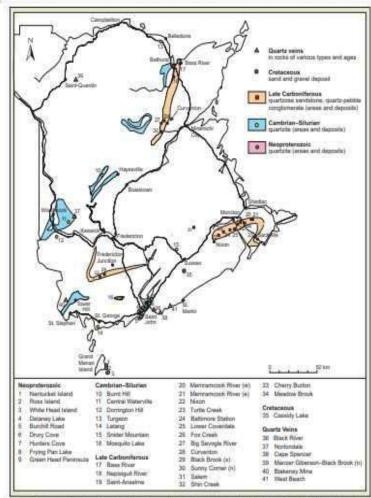



Figure 1. Types and locations of selected New Brunswick siltra deposite (see also NBDNR 2008s, 2008s, Numbered symbol representation deposits. Coloured areas show geological districts containing allos-enriched rocks.

- . The Cassidy Lake deposit near Sussex is New Brunswick's only known Cretaceous sand and gravel occurrence, most productive and longstanding silica operation.
- . Cassidy Lake sand and gravel (20 Mt of high-grade material averaging >99% SiO) deposit supports a major operation.



MCP_No_02-f.cdr (gnb.ca)

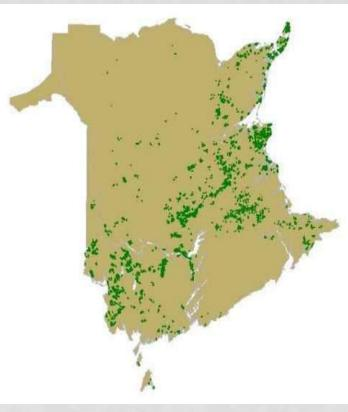
Credit: Cassidy Lake Mine



Peat Moss Quarries New Brunswick



- Peat is a substance that belongs to the landowner. About 70% of the peatlands with commercial potential are located on Crown lands.
- . New Brunswick is one of the leading producer of peat in Canada.
- . In 2013, the **production** of peat, including the cost of packaging, was **valued** at **\$150 million** and, **52 peat leases** were in good standing.



Credit: Summary 2016 2017 Indutry Statistic AREAS WEB.pdf (tourbehorticole.com)

Life Cycle of Mining

Prospecting & Early Exploration



Indigenous Business Opportunities



Mine Closure & Reclamation





Mineral Exploration



Mine Development



Mining



Mining and Exploration Reclamation

The requirements for reclamation are set forth in the *New Brunswick Mining Act* and this legislation regards mining as a **temporary use** of the land.



Peat: Sideways straw spreader Credit: **F. Quinty**



Abandoned Mining Sites New Brunswick

There are more than **377 mine openings** at **63** separate **mine sites** in
New Brunswick. Most of these openings **are on private lands**.

The Province recorded a liability of \$44 million for the remediation of 79 contaminated sites in 2019.

Approximately \$37 million relates to three mines in the Department of Natural Resources and Energy Development (DNRED), New Brunswick.

Chap7e.pdf (agnb-vgnb.ca)





ABANDONED MINE SITES POLICY (gnb.ca)



Reclaimed Mine Site





Credit: Xstrata

. **Reclamation site** of former **Heath Steele** underground/open pit zinc-lead mine, closed in 1999, located in the **Bathurst mining camp**, N.B.

untitled (bc-mlard.ca)

53



Progressive Reclamation Lamaque Mine, Val D'Or

- - Organic approach to mine's tailing sites progressive reclamation.
- Eldorado Gold Quebec has entered into a four-year partnership with Vallée-de-l'Or Regional
 County Municipality (MRCVO) enabling Lamaque
 Mine to acquire more than 15,000 metric tons/year of compost for \$100,000/year.









Credit: Eldorado Gold

March 2022

Casino Lac Leamy, Gatineau, Qu.

Critical and Strategic Minerals New Brunswick

The main **Critical** minerals used in **high tech** and **energy transition** are:

Graphite, Lithium, Nobium, Titanium, Vanadium, Zinc, Copper, Nickel, Cobalt, Rare earth elements and Platinum group elements.

Currently, New Brunswick does not have a plan dedicated to Critical minerals and the energy transition.

Only Graphite appears to have some potential. The Golden Grove graphite prospect is the best studied graphite deposit in New Brunswick, situated northeast of Saint John and suggest possibilities for amorphous graphite with limited potential for higher quality flake material.

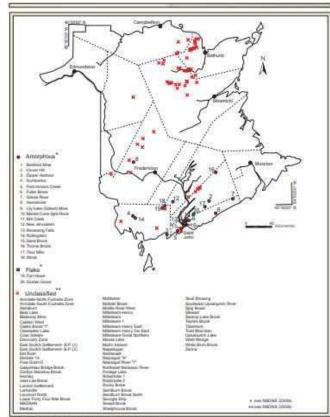


Figure 1. Location of selected New Brunswick graphile accumence

Credit: MCP No 03-e.cdr (gnb.ca)

A unique Canadian invention: Capital Pool Company Program (CPC) & TSX Venture Exchange

CPC, with its origins in **the junior mining** and oil and gas industries, this program supports earlier stage private companies to complete a **go public** transaction.

The CPC program is a unique listing vehicle exclusively offered by TSXV and accounted for almost 50% of new TSXV listings in the past 10 years.

THE **2-STEP** CPC PROCESS

Step 1 | CPC Initial Public Offering

- The CPC program introduces investors with financial market experience to entrepreneurs whose growth and development-stage companies require capital and public company management expertise.
- -- The CPC program enables seasoned directors and officers to form a Capital Pool Company with no assets other than cash and no commercial operations, **list it on TSX Venture Exchange**, and **raise a pool of capital**.

Step 2 | Qualifying Transaction

- The CPC then uses these funds to seek out an investment opportunity in a growing business.
- Once the **CPC** has acquired an **operating company**, its shares **continue trading as a regular listing** on TSX Venture Exchange.

Increased Indigenous Involvement in Mining









- . Various Agreements with Companies
- . Indigenous Company Contracts



Approvals for Exploration & Mine Development



. Employment



Exploration and Resource Definition

> 3 - 5 years

March 2022


Mine Permits > 3 - 6 years

Window of opportunity Investment funds available

Construction

> 2 - 4 years

New Brunswick's Report on Brunswick Geoscience Projects and Mineral Activities



- Summarizes exploration, mine development and mining activities of companies
 - Published annually by the New Brunswick's Geological Surveys Branch (GSB) of the Department of Energy and Resource Development (ERD)
 - More descriptive and less promotional than most online info summarizing mining activities
- Staff of GSB are a good source of free advice and expertise

ic 2019-1.pdf (gnb.ca)